www.cambridge.org/tro

# **Research Article**

**Cite this article:** Reyes-Chávez J, Quail M, Tarvin S, Kessler M, and Batke SP. Nowhere to escape – Diversity and community composition of ferns and lycophytes on the highest mountain in Honduras. *Journal of Tropical Ecology* https://doi.org/10.1017/ S0266467421000122

Received: 27 November 2020 Revised: 6 April 2021 Accepted: 10 May 2021

### Keywords:

Altitudinal gradients; Celaque; Central America; climate change; cloud forest; epiphytes; mid-elevation peak; species richness

Author for correspondence: Sven P. Batke, Email: sven.batke@edgehill.ac.uk

© The Author(s) 2021. Published by Cambridge University Press. This is an Open Access article, distributed under the terms of the Creative Commons Attribution licence (http:// creativecommons.org/licenses/by/4.0), which permits unrestricted re-use, distribution and reproduction, provided the original article is properly cited.



# Nowhere to escape – Diversity and community composition of ferns and lycophytes on the highest mountain in Honduras

CrossMark

Johan Reyes-Chávez<sup>1,2</sup><sup>10</sup>, Megan Quail<sup>2</sup>, Stephanie Tarvin<sup>2</sup>, Michael Kessler<sup>3</sup> and Sven P. Batke<sup>1,2</sup>

<sup>1</sup>Centro Zamorano de Biodiversidad, Departamento de Ambiente y Desarrollo, Escuela Agrícola Panamericana, Francisco Morazán, Honduras; <sup>2</sup>Biology Department, Edge Hill University, Ormskirk, L39 4QP, United Kingdom and <sup>3</sup>Systematic and Evolutionary Botany, University of Zurich, 8008 Zurich, Switzerland

### Abstract

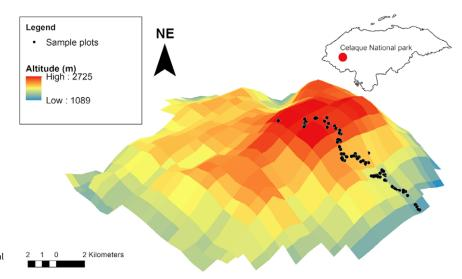
IPCC predictions for Honduras indicate that temperature will increase by up to  $3-6^{\circ}$ C and precipitation will decrease by up to 7-13% by the year 2050. To better understand how fern and lycophyte communities might be affected by climate change, we comprehensively surveyed the community compositions of ferns and lycophytes at Celaque National Park, the highest mountain in Honduras. We surveyed a total of 80 20 × 20 m<sup>2</sup> plots along an altitudinal gradient of 1249–2844 m a.s.l., identifying all species and estimating their abundances. We recorded a total of 11,098 individuals from 160 species and 61 genera. Community composition was strongly influenced by changes in altitude, precipitation and the abundance of bryophytes (a proxy for air humidity). Of the 160 species, 63 are expected, under a RCP2.6 scenario for the year 2050, to shift their range fully or partially above the maximum altitude of the mountain. Of these, 65.1% are epiphytes. We found that species with narrow altitudinal ranges at high altitudes were more at risk. Our study indicated that conservation efforts should prioritise higher altitudinal sites, focusing particularly on preserving the vulnerable epiphytic fern species, which are likely to be at greater risk.

### Introduction

Mountains are ideally suited to study the effect of climate change on species distributions due to their rapid variability of climate over short altitudinal distances (Kessler et al. 2016; Rogora et al. 2018). In addition, these geographic features often harbour a very diverse and unique assemblage of fauna and flora and form regional biodiversity hotspots of high conservation importance (Lomolino 2001). Many of these species have discrete altitudinal distributions, determined partially by their biology and the historical distribution of each species, amongst other factors (Watkins et al. 2006). Current evidence suggests that plant species ranges have seen an average increase of approximately 30-36 m upwards along altitudinal gradients over the last 10 years, an affect that can be attributed to climate change (Jump et al. 2012; Lenoir et al. 2008; Morueta-Holme et al. 2015). Projections suggest that under a 1.5°C increase scenario, we can anticipate further upward shifts in altitude and a loss of >50% of the geographic range of 8% of plant species by the year 2030 (IPCC 2018). Tropical locations, in particular, are believed to show exacerbated effects of climate change on altitudinal distribution patterns, largely due to the narrow optimal temperature ranges of tropical species (Feeley & Silman 2010), with beneficial effects for some species and detrimental results for others (Gibson-Reinemer & Rahel 2015).

Upslope shifts have potentially negative implications for future diversity, by increasing the risk of extinction for species that occupy high-altitude sites and that have a narrower range size (Colwell *et al.* 2008). As such, altitudinal distribution patterns have been studied for several decades, with particular focus on tropical forest vegetation (Cardelus *et al.* 2006; Ibisch *et al.* 1996; Kessler 2001; Kidane *et al.* 2019; Krömer *et al.* 2005; Rahbek 1995; Richards 1952; Wolf 1993; Zhou *et al.* 2019). However, many Central and South American studies have mostly focused on countries such as Costa Rica (Stroud & Feeley 2017), whilst other areas, including Honduras, have been largely neglected, making generalisations on the effect of climate change on species altitudinal distributions difficult. In particular, the limited attention that Honduras has received has also been restricted to a small number of taxonomic groups. The greatest concentration of these studies in Honduras has focused on birds (Jones *et al.* 2020; Neate-Clegg *et al.* 2018), with fewer studies investigating invertebrates (Anderson & Ashe 2000) and plants (Imbach *et al.* 2013).

Ferns and lycophytes are especially vulnerable to increased temperatures and decreased precipitation, which are both predicted under future climate change, and their responses to these



**Figure 1.** Digital elevation model (DEM) of Celaque National Park. Points show the sample locations (n = 80).

conditions will likely differ between terrestrial and epiphytic species (Mandl et al. 2010). As a result, this climate sensitive, globally distributed and diverse group of plants has received substantial attention in the literature on global altitudinal distribution pattern studies; both directly (Kessler et al. 2001; Kluge & Kessler 2011; Mandl et al. 2010; Watkins et al. 2006) and indirectly (Sánchez-González et al. 2010). However, there is still a severe lack of available distribution data for ferns and lycophytes from some Central American countries such as Honduras, and there is currently no specific distributional data available for epiphytic ferns and lycophytes from anywhere in Honduras. For example, epiphytes until now have only been exclusively studied in Honduras in the context of disturbance events (Batke & Kelly 2015) and biogeographical comparisons (Batke et al. 2016). This is a concerning realisation when considering that Honduras contains a high percentage of vascular epiphytes relative to the overall flora of the country (e.g. >30% of 908 vascular plant species in Cusuco National Park) and compared to other Central America countries (Batke et al. 2016).

In contrast to the geographical limitations of plant altitudinal distribution research in Honduras, the theory behind the migration of plants upwards along altitudinal gradients has been well established elsewhere. It is believed that climate warming offers more optimal conditions that favour the establishment and survival of plant species at the upper limits of their temperature ranges (Adams & Kolb 2005), effectively resulting in an upslope 'march'. Other theories have also been used to explain upslope plant shifts, such as the synchronous 'lean' response, although these hypotheses are not mutually exclusive and may occur in sequence or combination (Breshears et al. 2008). However, the individual response of particular plant groups has been shown to vary greatly (Grau et al. 2007, 2011; Wolf et al. 2016). For example, epiphytes, which are restricted to life in the canopy, are often separated from the terrestrial soil environment (Zotz & Hietz 2001; Zotz et al. 2001) and have been suggested to therefore respond very differently compared to terrestrial plants (Nervo et al. 2019); particularly as epiphytes are also highly sensitive to changing climate conditions (Ellis 2013; Ellis & Coppins 2007, 2009, 2010; Hsu et al. 2012; Zotz & Bader 2009). Thus, the lack of altitudinal distribution data on terrestrial and epiphytic ferns and lycophytes from Honduras currently prevents us to compare plant distributional responses to predicted changes in future climate to other biodiversity hotspots (Marchese 2015; Myers et al. 2000).

To improve our understanding of fern community assemblages across the greatest altitudinal range in Honduras, in this study, we (1) investigated for the first time how species richness, diversity, and community composition patterns of ferns and lycophytes changes along an altitudinal gradient on the highest mountain in Honduras, (2) tested whether there are differences within these patterns between epiphytes and terrestrial species, (3) attempted to identify the underlying environmental factors that drive these patterns, and (4) identified which species are likely to be at greater risk under predicted changes in climate. It is hoped that the data from this study can help us to better understand and generalise the effect of future changes in climate on plant distributions in tropical mountain forests.

# Methods

### Study site

Celaque Mountain National Park (14°32'08"N, 88°42'26"W) is located within the western region of Honduras, between the departments of Copán, Lempira, and Ocotepeque (Figure 1). The term 'Celaque' comes from the Lenca word 'Celac', which means 'cold water' or 'ice water' and is a reference to the large quantity of flowing water in the park (Flores *et al.* 2012). The protected area contains the highest mountain in Honduras, with an altitude of 2849 m above sea level (a.s.l.).

The topography in Celaque is rugged with sandy and shallow soils (Archaga 1998). The vegetation community classification has not been well defined, but it has been broadly described as *Pinus-Quercus* (pine-oak) forest at lower altitude and transitional mixed broad-leaf/pine montane forest at middle to upper altitude. Above 2200 m, the transitional forest gives way to mainly broadleaved species (Archaga 1998; Southworth *et al.* 2004). Celaque is believed to be one of the most biologically important sites for plants in Honduras due to its high degree of endemism and diversity (Hermes *et al.* 2016; ICF 2016). With 217 species recorded to date, ferns species are particularly abundant in Celaque. It is believed to be the most species-rich nature reserve in the country for this group (Chávez *et al.* 2020; Reyes-Chávez *et al.* 2018; Rojas-Alvarado 2012, 2017), with two of the seven known Honduran endemic fern species occurring there.

### Plot selection

We surveyed a total of 80 20  $\times$  20 m<sup>2</sup> (400 m<sup>2</sup>) plots between August 2018 and July 2019, along an altitudinal gradient of 1595 m (1249-2844 m a.s.l) (Figure 1). Every 100 m in altitude, we selected five plots using a stratified random design, focusing on the most representative forest types including ravines and riparian zones, but excluding canopy gaps, landslides, or other highly disturbed areas where possible. Between 2200 and 2400 m, the topography of Celaque was very steep (an approximate slope of 60%), which made it unsafe to sample plots at 2300 m. In each plot, we surveyed fern and lycophyte richness and abundance (by counting every individual in each plot) following Kessler & Bach (1999) and Karger et al. (2014). For species with long rhizomes, individuals were counted by identifying clumps, which most likely represented genets. We collected epiphytes by searching for low hanging individuals or fallen branches, as well as a visual search using binoculars from a suitable vantage point.

We identified all ferns and lycophytes to species. Where necessary, we collected voucher specimens for further analysis and verification. In the case of the genus *Elaphoglossum* Schott ex J. Sm., we collected a sample of each morphospecies for closer laboratory examination and counted the number of each type found in each plot.

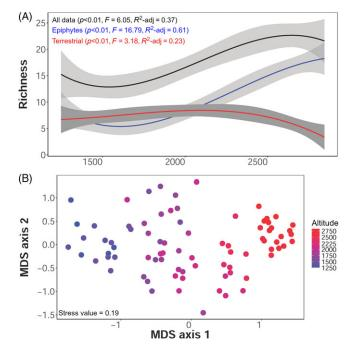
For each plot, we measured inclination using a clinometer and estimated the amount of soil covered by plants or rocks and total cover of bryophytes on canopy branches as a proxy for air humidity (Karger *et al.* 2012). Percentage soil covered by plants or rocks and total bryophyte cover were visually estimated in the field to the nearest 5%. All estimations were carried out by the same individual.

All the samples were deposited at EAP herbarium of Zamorano University, Honduras. Collections were identified using *Flora Mesoamericana* (Moran 1997), *The Pteridophytes of Mexico* (Mickel & Smith 2004), and other relevant publications (Gonzales & Kessler 2011; Rojas-Alvarado 2003). We followed PPGI (2016) and Hassler & Schmitt (2020) for species classification.

### Data analysis

A digital elevation model (DEM) of the park was created using a 50-m contour map. The model was created using scene in ArcGIS 10.8 (ESRI 2020).

The community data were visualised using nonmetric multidimensional scaling (NMS), and Simpson diversity was calculated with the R 'vegan' package (R Developing Core Team 2020). To identify the most important response variable that affected Simpson diversity and fern/lycophyte community composition in Celaque, the Simpson diversity and NMS community scores were correlated in a random/mixed-effects meta-regression model with all response variables. We used the 'glmulti' package in R for this analysis (R Developing Core Team 2020). We fitted the metaregression model separately for NMS axis 1 and 2. In addition, Simpson diversity was also separately fitted for epiphyte and terrestrial species. The relative model average importance of each variable was plotted and the best-fit model selected using Akaike's information criterion (AIC) (Batke & Kelly 2014). We used a 0.8 cut-off to differentiate between important and less important variables (Calcagno & de Mazancourt 2010). In order to assess the richness distribution of terrestrial and epiphytic species along an altitudinal gradient, a spline regression was fitted with a series of polynomial segments using R (Bruce et al. 2020; R Developing Core Team 2020).

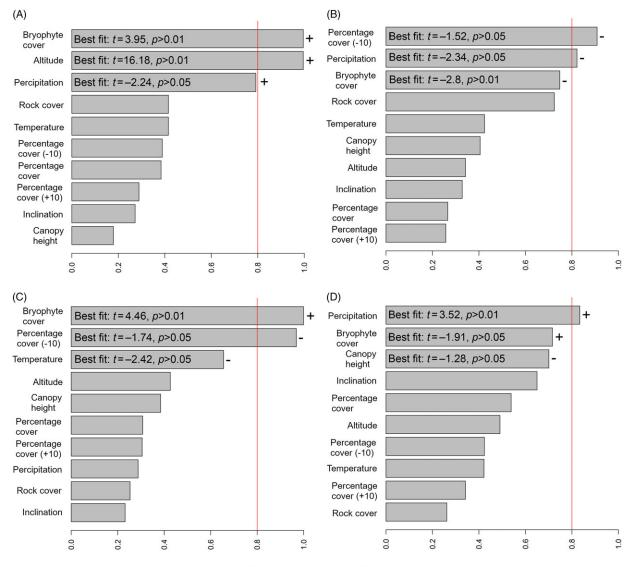


**Figure 2.** Plot species richness along an altitudinal gradient in Celaque National Park, Honduras (A). Spline regression was fitted with a series of polynomial segments. The mean (solid lines) and standard error (grey shading) are shown only for visualisation purposes. Multidimensional scaling of the community composition data (all life forms) was used to identify community similarities between altitudinal plots (n = 80) (B). Panel B shows a two-dimensional ordination of axis 1 and 2 with individual plots highlighted by different colours based on their altitude (blue to red = low to high altitude).

We extracted current temperature and precipitation data for Celaque from Karger et al. (2017) and climate predictions for temperature and precipitation for western Honduras for the years 2050 and 2100 for RCP2.6 and RCP8.5 from the Fifth Assessment Report (IPCC 2014). To assess altitudinal shifts, as expected from warming and decreases in precipitation, we calculated the lapse rates following Burt & Holden (2010). For each species, we used the rearranged fitted linear equations for the temperature and quadratic equations for the precipitation projections (i.e. solving for x), to calculate altitudinal changes for temperature and precipitation of each climate scenario and year, respectively. We then calculated the number of species that lost all or some of their altitudinal range for each year and climate change scenario. A full loss of range was defined when the minimum altitude of a given species exceeded that of the highest point of the mountain (i.e. 2849 m).

## Results

We recorded a total of 11,098 individual ferns and lycophytes from 160 species and 61 genera (Supplementary Material – Table S1). Of the 11,098 individuals, 7,036 were epiphytes (78 species) and 4,062 were terrestrial plants (82 species). The five species with the highest abundance were *Elaphoglossum latifolium* (Sw.) J. Sm. (527 individuals), *Blechnum occidentale* L. (394 individuals), *Niphidium crassifolium* (L.) Lellinger (393 individuals), *Pecluma dulcis* (Poir.) F.C. Assis & Salino (370 individuals), and *Polypodium fissidens* Maxon (361 individuals). When analysing both life forms together, species richness were highest at high-altitudinal sites (~2000–2600 m) (Figure 2A). The same pattern was found for





**Figure 3.** Relative model-averaged importance of terms calculated using a random/mixed-effects meta-regression model for NMS axis 1 (A), axis 2 (B) and Simpson epiphyte (C) and terrestrial diversity (D). The importance for a predictor is equal to the sum of the weights for the models in which the variable appears. The vertical red line is drawn at 0.8 and denotes the cut-off to differentiate between important and less important variables. The model results that are shown for each of the first three variable terms are the best-fit models following AIC selection. The plus and minus symbols denote the direction of the relationships.

epiphytes, whereas terrestrial species had highest richness around ~2000 m, showing a hump-shaped relationship with altitude (Figure 2A).

Current altitudinal range sizes did not differ significantly between epiphytes and terrestrial plants (p > 0.05). However, range sizes were proportionally smaller at low- and high-altitudinal sites compared to middle altitudinal sites (not shown).

Community composition in Celaque National Park was strongly influenced by changes in altitude. Higher-altitude sites were floristically different compared to low-altitude sites. An NMS ordination (stress = 0.19) clearly illustrated a transitional change in community similarity along axis 1 (Figure 2B), which was strongly driven by altitude, bryophyte cover, and precipitation (Figure 3A & B; Table 1).

Similarly, Simpson diversity for epiphytes positively correlated to a high abundance of bryophytes, low cover of ground vegetation and low temperatures. It needs to be noted that although ground vegetation cover was an important model factor, it was non-significant for the best-fit model (Figure 3C; Table 1). Terrestrial species diversity on the other hand were positively correlated with high rain fall, high bryophyte cover and low canopy height; however, only precipitation was statistically significant in the best-fit model for terrestrial species (Figure 3D; Table 1). Bryophyte cover was positively correlated with altitude (F = 14.22,  $R^2$ -adj = 0.55, p < 0.01).

Based on IPCC predictions for western Honduras, we are expected to see a temperature increase between 3°C and 6°C and a precipitation decrease between 7% and 13% (Figure 4). Of the 160 species identified, between 7 and 32 species are expected to shift their ranges above the maximum altitude (2849 m) of the highest mountain in Honduras (Supplementary Material Table S1; Table 2; Figure 5). Generally, epiphytes were more negatively affected at high-altitudinal sites compared to terrestrial species due to their narrower range sizes at high altitude and **Table 1.** Random/mixed-effects meta-regression model results for the best-fit models, where NMS axis 1 and 2 and Simpson diversity was modelled as a response variable for different explanatory variables. AIC was used to select the best-fit model for each response variable

Response variable	Explanatory variables	Estimate	Std. error	<i>t</i> -value	<i>p</i> -Value
Axis 1 (AIC = 8.69)	Altitude	0.0017	0.0001	16.18	<0.01
	Bryophyte cover	0.0069	0.0017	3.95	<0.01
	Percentage cover (–10)	-0.0021	0.0018	-1.16	ns
	Precipitation	0.0014	0.0006	2.24	<0.05
Axis 2 (AIC = 115.86)	Bryophyte cover	-0.0081	0.0029	-2.80	<0.01
	Rock cover	-0.0060	0.0031	-1.96	ns
	Percentage cover (–10)	-0.0052	0.0034	-1.52	ns
	Precipitation	-0.0023	0.0010	-2.33	<0.05
Simpson epiphytes (AIC = 117.22)	Bryophyte cover	0.0157	0.0035	4.46	<0.01
	Percentage cover (–10)	-0.0064	0.0037	-1.74	ns
	Temperature	-0.0753	0.0311	-2.42	<0.05
Simpson terrestrial (AIC = 111.59)	Bryophyte cover	0.0058	0.0030	1.91	ns
	Canopy height	-0.0105	0.0082	-1.28	ns
	Percentage cover	0.0063	0.0038	1.69	ns
	Inclination	0.0076	0.0047	1.63	ns
	Precipitation	0.0034	0.0010	3.52	<0.01

**Table 2.** Number of species per life forms for each year and climate change scenario that are likely to loss part or all of their range

Range lost	Life form	20	2050		2100	
		RCP2.6	RCP8.5	RCP2.6	RCP8.5	
None	Epiphyte	37	37	29	23	
	Terrestrial	60	61	54	40	
	Sub-total	97	98	83	63	
Some	Epiphyte	37	37	31	35	
	Terrestrial	19	18	19	31	
	Sub-total	56	55	50	66	
All	Epiphyte	4	4	18	20	
	Terrestrial	3	3	9	11	
	Sub-total	7	7	27	31	
	Total	160	160	160	160	

negative association with higher air temperatures (Table 1; Figure 3C). The percentage mean altitudinal range lost was between 10% and 18% higher in epiphytes compared to terrestrial ferns. For example, of the eight known Hymenophyllaceae Mart. (filmy ferns) epiphytes found in this study, four would lose 100% of their suitable habitat range, whereas another two would lose between 9% and 87% of their range.

### Discussion

There has been limited research into the altitudinal distribution patterns of epiphytic and terrestrial fern and lycophytes along mountain ranges, especially in the context of climate change. To our knowledge, our study is the first to explore these changing patterns in Honduras. Understanding plant distribution patterns and identifying the most vulnerable species under future predicted change in climate along altitudinal gradients is important, as it has been shown that highaltitude species are particularly vulnerable under rising atmospheric temperatures (Freeman et al. 2018). Increased atmospheric temperatures and decreased water availability from changes in precipitation and cloud formation have been suggested to exacerbate species losses in high-altitudinal sites (Still et al. 1999), due to a loss in suitable habitat conditions for those species that have a small-high altitudinal range. These changes in climate are particularly relevant to mountain systems, which exhibit rapid changes in environmental conditions across an altitudinal gradient (Rogora et al. 2018), relative to their specific geographic region (Kessler et al. 2016), with evidence to suggest that mountains offer an 'elevator to extinction' for highelevation species (Freeman et al. 2018).

Previous studies that investigated the effect of climate change on plant distributions in mountains have often focused on nontropical mountain biomes, including temperate (Allen & Lendemer 2016; Janssen *et al.* 2019), Mediterranean (Di Nuzzo *et al.* 2021), alpine (Saiz *et al.* 2021) and subtropical localities (Song *et al.* 2012). Fewer studies have specifically focused on tropical locations (Acevedo *et al.* 2020; Hsu *et al.* 2014; Pouteau *et al.* 2016), and with even less data are available for biodiversity hotspots in Central or South America (Acevedo *et al.* 2020). In addition, the altitudinal distribution of selected groups of epiphytes in these understudied tropical montane regions, specifically for epiphytic ferns and lycophytes, remain vastly underexplored (Pouteau *et al.* 2016), making comparisons difficult between Honduras and other localities.

We document here, for the first time, the altitudinal distribution patterns of epiphytic and terrestrial ferns in Honduras along the highest mountain in this country. Our study shows that epiphytes along this mountain exhibit small-high altitudinal ranges. This narrow range has important implications for epiphyte survival, resulting in a greater risk of extinction under future predicted changes in climate, as the ranges of some of these species are likely to shift beyond the maximum elevation of the mountain. For instance, we found that, although species of both epiphytic and terrestrial life forms with narrow range sizes are at high risk in Celaque NP under future IPCC predictions for Honduras, epiphytes were more vulnerable. This is attributed to the higher species richness and abundance of epiphytes at high-altitude plots (ca. 2466–2866 m) under current climate conditions, compared to terrestrial species, which had a higher abundance and richness at mid-altitude. As a result, of the 63 species identified to be at risk (partial or total loss of range) under RCP2.6 for the year 2050, 65.1% were epiphytic taxa, despite epiphytes making up less than 50% of all species recorded. The higher richness in epiphytes at high-elevation sites is thus likely to make them more vulnerable to change in climate conditions, due to their differences in response to environmental conditions compared to terrestrial species

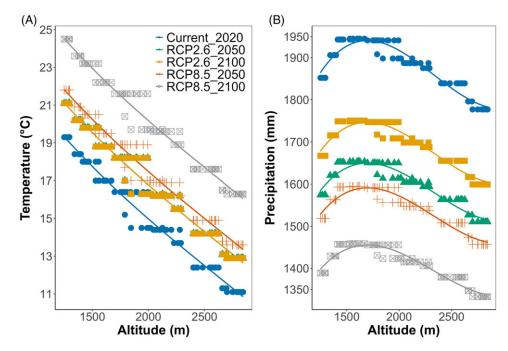
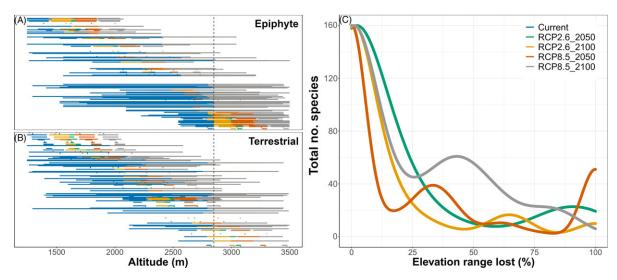


Figure 4. Mean annual temperature (A) and precipitation (B) for the 80 sample locations at Celaque National Park, Honduras. Current mean annual temperature and precipitation was extracted from Karger *et al.* (2017). Climate projections of western Honduras for the years 2050 and 2100 were extracted from IPCC (2014). Current = blue dots; RCP2.6 for 2050 = green triangles; RCP2.6 for 2100 = yellow squares; RCP8.5 for 2050 = orange pluses; RCP2.6 for 2050 = grey squares with a diagonal cross.



**Figure 5.** Current and projected species altitudinal ranges for RCP2.4 and 8.5 for the year 2050 and 2100 separated between epiphytic (A) and terrestrial species (B). Each horizontal line represents a single species. For visualisation purposes, the species names are not shown on the y-axis for panel A and B. The vertical dashed line shows the maximum altitude of the mountain. Panel C shows the density distribution of the percentage altitudinal range lost for each scenario and year, weighted by the number of species. Current = blue; RCP2.6 for 2050 = green; RCP2.6 for 2100 = yellow; RCP8.5 for 2050 = orange; RCP2.6 for 2050 = grey.

(Benzing 1990) and their closer range proximity to the maximum elevation of the mountain. Similar results were reported from studies on other vascular and non-vascular species (Zotz & Bader 2009). For instance, many epiphytic ferns are anchored in the forest canopy with no direct connection to the terrestrial soil environment, relying on dead organic canopy matter for nutrients and rain or atmospheric water vapour for moisture input (Benzing 1998; Foster 2001; Hsu *et al.* 2014; Zotz & Bader 2009). Terrestrial species on the other hand are intimately connected to the forest soil through their root system and thus rely much less on atmospheric moisture and canopy organic substrata for their water requirements and nutrient uptake.

Our study demonstrated that 7–31 species of lycophytes and ferns are likely to lose 100% of their range between 2050 and 2100. Epiphytic ferns, however, are likely to have a higher loss of species compared to terrestrial ferns due to their higher predicted range loss (i.e. 10–18% more than terrestrial species). Global simulation of 2°C increase in temperature by 2100 has been predicted to result in the loss of over half the range of 16–57% of plant species (Smith *et al.* 2018; Warren *et al.* 2018), suggesting that our findings are for some species above the global average. We found that particularly, epiphytic ferns that require a continuous water supply, such as species of the genus *Hymenophyllum* Sm. (Hymenophyllaceae), are predicted to be of greater risk. *Hymenophyllum* species are found abundantly in humid tropical forests and have been characterised as shade plants, which are well adapted to low light but require ample water supply (Evans 1964; Richards & Evans 1972). These species are considered good indicators of high atmospheric humidity (Hietz & Hietz-Seifert 1995) and due to their dependency on moist habitats, they are extremely sensitive to water loss because of their single-layer cell structure and lack of a well-developed cuticle and stomata (Proctor 2003).

The higher species richness of epiphytes at a higher altitude in Honduras is likely the result of increased precipitation and more continuous water supply (McAdam & Brodribb 2012; Nervo et al. 2019). Epiphytic species that are sensitive to water availability appeared to favour higher altitudinal sites, with lower-temperature conditions, increased cloud formation and a supply of fine and frequent precipitation compared to low-altitudinal sites (Bhattarai et al. 2004; Frahm & Gradstein 1991). This was demonstrated by the change in community composition along the altitudinal gradient, with a higher prevalence of epiphytic bryophytes at higher-altitudinal plots in our study. Thus, future predicted changes in climate may alter the suitability of these conditions for climate-sensitive epiphytes in Honduras, both directly by changes in climate and indirectly by likely decreases in moisture availability through the bryophyte branch communities. Bryophytes, specifically, can be important for the survival of epiphytic ferns, as increased bryophyte cover facilitates epiphyte establishment (Winkler et al. 2005) as well as water interception and storage (Ah-Peng et al. 2017; Oishi 2018). In addition, water availability is an important aspect in the fern life cycle as well as for the survival of mature plants, which have less specific stomatal control than angiosperms (McAdam & Brodribb 2013).

Comparisons with previous studies of altitudinal distribution patterns in relation to climate change are challenging due to the complete lack of studies within Honduras and limited studies that investigated tropical epiphytic ferns and lycophytes. Interestingly, we found that epiphyte richness was particularly high at highelevation sites, which we believed was one of the key driving factors for epiphytes exhibiting a higher range loss compared to terrestrial species under future predicted changes in climate. In comparison, other studies that investigated vascular epiphyte richness along mountains often found a mid-elevation peak in species richness (Hsu *et al.* 2014; Pouteau *et al.* 2016). Therefore, it is likely that the underlying distribution patterns of ferns and lycophytes at a given site will ultimately determine the severity of climate change on the specific life form ranges (e.g. epiphytes vs. terrestrial species).

In conclusion, higher temperatures under future predicted climate change may contribute to increases in total canopy evapotranspiration (Calanca et al. 2006; Jung et al. 2010), particularly at higher altitudinal sites. With climate change forecasts predicting rising global temperatures and decreases in precipitation (IPCC 2014), tropical montane forests are likely to experience reductions in cloud immersion due to a shift in cloud layers (Foster 2001; Karmalkar et al. 2011; Lawton et al. 2001; Still et al. 1999). These indirect effects of changing climatic conditions have the potential to exacerbate epiphyte species upward range shifts in the tropical montane forests of Honduras (Nadkarni & Solano 2002), as demonstrated in our study. To minimise the potential negative effect of these upward range shifts under future changes in climate, at least at a local and regional level, current conservation strategies in Honduras would require drastic conservation interventions (e.g. assistant migration and ex situ conservation methods) in order to ensure the survival of many of these highaltitude species. However, a lack of robust information on the

distribution of ferns across most of Honduras exacerbates the problem. This issue must be addressed as climate change-induced species responses will ultimately affect plant community composition and distributions in Honduras and elsewhere. The highest mountain in Honduras studied here, has and will in the future, provide insight for the first time into how quickly plant communities will respond to changes in climate. Our study has already indicated that specifically high-altitude fern communities in Celaque will change and/or disappear, and it is likely that similar responses threaten species elsewhere.

Supplementary material. To view supplementary material for this article, please visit https://doi.org/10.1017/S0266467421000122

Acknowledgements. We are incredibly grateful to the MAPANCE management team, especially to Hermes Vega for the logistic support during the field trips. We would like to thank Eric van den Berghe and Rina Díaz-Maradiaga from the EAP Herbarium at Zamorano University, Thom Dallimore from Edge Hill University, Katie Kay, David Wright and Klaus Wiese from the Universidad Nacional Autónoma de Honduras for their invaluable advice during the project. We would like to thank Farlem España, Enrique Segura, Juan Rodriguez, Ali Rubio, Nicole Sikkafy, Lodwin Onil and Cristopher Antunez for their help during the data collection.

**Funding.** This project was supported by the Rufford Foundation (grant number 23585-1), by Idea Wild with an equipment grant to JRC and by an Edge Hill University Research Invest Fund to SPB.

### References

- Acevedo MA, Beaudrot L, Meléndez-Ackerman EJ & Tremblay RL (2020) Local extinction risk under climate change in a neotropical asymmetrically dispersed epiphyte. *Journal of Ecology* 108, 1553–1564.
- Adams HD & Kolb TE (2005) Tree growth response to drought and temperature in a mountain landscape in northern Arizona, USA. *Journal* of Biogeography 32, 1629–1640.
- Ah-Peng C, Cardoso AW, Flores O, West A, Wilding N, Strasberg D & Hedderson TAJ (2017) The role of epiphytic bryophytes in interception, storage, and the regulated release of atmospheric moisture in a tropical montane cloud forest. *Journal of Hydrology* 548, 665–673.
- Allen JL & Lendemer JC (2016) Climate change impacts on endemic, high-elevation lichens in a biodiversity hotspot. *Biodiversity and Conservation* 25, 555–568.
- Anderson RS & Ashe JS (2000) Leaf litter inhabiting beetles as surrogates for establishing priorities for conservation of selected tropical montane cloud forests in Honduras, Central America (Coleoptera; Staphylinidae, Curculionidae). *Biodiversity & Conservation* 9, 617–653.
- Archaga V (1998) Descripcion fisica y caracterizacioñ del Parque Nacional Montaña de Celaque. Santa Rosa de Copañ: AFE-COHDEFOR y GTZ. 15 pp.
- Batke S, Cascante-Marín A & Kelly DL (2016) Epiphytes in Honduras: a geographical analysis of the vascular epiphyte flora and its floristic affinities to other Central American countries. *Tropical Ecology* 57.
- Batke SP & Kelly DL (2014) Tree damage and microclimate of forest canopies along a hurricane-impact gradient in Cusuco National Park, Honduras. *Journal of Tropical Ecology* 30, 457–467.
- Batke SP & Kelly DL (2015) Changes in the distribution of mechanically dependent plants along a gradient of past hurricane impact. AoB Plants 7, 1–12.
- **Benzing DH** (1990) Vascular epiphytes general biology and related biota. Cambridge: Cambridge University Press, 376 pp.
- Benzing DH (1998) Vulnerabilities of tropical forests to climate change: the significance of resident epiphytes. *Climatic Change* 39, 519–540.
- Bhattarai KR, Vetaas OR & Grytnes JA (2004) Fern species richness along a central Himalayan elevational gradient, Nepal. *Journal of Biogeography* 31, 389–400.
- Breshears DD, Huxman TE, Adams HD, Zou CB & Davison JE (2008) Vegetation synchronously leans upslope as climate warms. Proceedings of the National Academy of Sciences 105, 11591–11592.

- **Bruce P, Bruce A & Gedeck P** (2020) *Practical statistics for data scientists:* 50+ essential concepts using R and Python. O'Reilly Media.
- Burt T & Holden J (2010) Changing temperature and rainfall gradients in the British Uplands. *Climate Research* **45**, 57–70.
- Calanca P, Roesch A, Jasper K & Wild M (2006) Global warming and the summertime evapotranspiration regime of the alpine region. *Climatic Change* **79**, 65–78.
- Calcagno V & De Mazancourt C (2010) glmulti: an R package for easy automated model selection with (generalized) linear models. *Journal of Statistical Software* 34, 1–29.
- Cardelus CL, Colwell RK & Watkins JE (2006) Vascular epiphyte distribution patterns: explaining the mid-elevation richness peak. *Journal of Ecology* 94, 144–156.
- Chávez JDR, Maradiaga RFD & Rodríguez HLV (2020) New records and notes on the genus *Phanerophlebia* (Dryopteridaceae) in Honduras. *Acta Botanica Mexicana* 127.
- Colwell RK, Brehm G, Cardelús CL, Gilman AC & Longino JT (2008) Global warming, elevational range shifts, and lowland biotic attrition in the wet tropics. *Science* 322, 258–261.
- Di Nuzzo L, Vallese C, Benesperi R, Giordani P, Chiarucci A, Di Cecco V, Di Martino L, Di Musciano M, Gheza G & Lelli C (2021) Contrasting multitaxon responses to climate change in Mediterranean mountains. *Scientific Reports* **11**, 1–12.
- Ellis CJ (2013) A risk-based model of climate change threat: hazard, exposure, and vulnerability in the ecology of lichen epiphytes. *Botany* **91**, 1–11.
- Ellis CJ & Coppins BJ (2007) Changing climate and historic-woodland structure interact to control species diversity of the 'Lobarion' epiphyte community in Scotland. *Journal of Vegetation Science* 18, 725–734.
- Ellis CJ & Coppins BJ (2009) Quantifying the role of multiple landscape-scale drivers controlling epiphyte composition and richness in a conservation priority habitat (juniper scrub). *Biological Conservation* 142, 1291–1301.
- Ellis CJ & Coppins BJ (2010) Integrating multiple landscape-scale drivers in the lichen epiphyte response: climatic setting, pollution regime and woodland spatial-temporal structure. *Diversity and Distributions* **16**, 43–52.
- Esri (2020) Arcgis. ESRI (Environmental Systems Resource Institude), Redlands, California.
- Evans AM (1964) Ameiotic alternation of generations: a new life cycle in the ferns. Science 143, 261–263.
- Feeley KJ & Silman MR (2010) Biotic attrition from tropical forests correcting for truncated temperature niches. *Global Change Biology* 16(6), 1830–1836.
- Flores E, Sánchez A, Castellanos N, Ávila R, Zelaya E & Paz G (2012) Plan de Manejo Parque Nacional Montaña de Celaque periodo 2012-2016. Mancomunidad de Municipios del Parque Nacional Montaña de Celaque (MAPANCE), Instituto de Conservación Forestal (ICF), Deutsche Gesellschaft Fur Internationale Zusammenarbeit (GIZ). 173 pp.
- Foster P (2001) The potential negative impacts of global climate change on tropical montane cloud forests. *Earth-Science Reviews* 55, 73–106.
- Frahm J-P & Gradstein SR (1991) An altitudinal zonation of tropical rain forests using byrophytes. *Journal of Biogeography* 18, 669–678.
- Freeman BG, Lee-Yaw JA, Sunday JM & Hargreaves AL (2018) Expanding, shifting and shrinking: The impact of global warming on species' elevational distributions. *Global Ecology and Biogeography* 27, 1268–1276.
- Gibson-Reinemer DK & Rahel FJ (2015) Inconsistent range shifts within species highlight idiosyncratic responses to climate warming. *PLoS ONE* 10, e0132103.
- **Gonzales J & Kessler M** (2011) A synopsis of the Neotropical species of *Sticherus* (Gleicheniaceae), with descriptions of nine new species. *Phytotaxa* **31**, 1–54.
- Grau O, Grytnes J-A & Birks HJB (2007) A comparison of altitudinal species richness patterns of bryophytes with other plant groups in Nepal, Central Himalaya. *Journal of Biogeography* 34, 1907–1915.
- Grau O, Ninot J, Font X, Ferré A & Grytnes J-A (2011) Trends in altitudinal distribution of plant diversity in the Catalan Pyrenees. Actes del IX col·loquI InternacIonal de BotànIca Pirenaico-cantàbrIca A ordIno. Andorra, pp. 171–180.
- Hassler M & Schmitt B (2020) Checklist of Ferns and Lycophytes of the World. Botanical Garden of the Karlsruhe Institute of Technology. Available at https://worldplants.webarchiv.kit.edu/ferns/statistics.php.

- Hermes V, Cetzal-Ix W, Edgar M & Romero-Soler K (2016) Nuevos registros para la flora de Honduras y el Parque Nacional Montaña de Celaque. *Acta Biologica Colombiana* 21, 635–644.
- Hietz P & Hietz-Seifert U (1995) Composition and ecology of vascular epiphyte communities along an altitudinal gradient in central Veracruz, Mexico. *Journal of Vegetation Science* 6, 487–498.
- Hsu RC-C, Oostermeijer JGB & Wolf JH (2014) Adaptation of a widespread epiphytic fern to simulated climate change conditions. *Plant Ecology* **215**, 889–897.
- Hsu RC-C, Tamis WLM, Raes N, De Snoo GR, Wolf JHD, Oostermeijer G & Lin S-H (2012) Simulating climate change impacts on forests and associated vascular epiphytes in a subtropical island of East Asia. *Diversity and Distributions* 18, 334–347.
- **Ibisch PL, Boegner A, Nieder J & Bartholott W** (1996) How diverse are neotropical epiphytes? An analysis based on the 'Catalogue of the flowering plants and gymnosperms of Peru'. *Ecotropica* **2**, 13–28.
- ICF (2016) Plan de Manejo del Parque Nacional Montaña de Celaque 2016-2027. Mapance, Gracias, Lempiras: ICF, 87 pp.
- **Imbach PA, Locatelli B, Molina LG, Ciais P & Leadley PW** (2013) Climate change and plant dispersal along corridors in fragmented landscapes of Mesoamerica. *Ecology and Evolution* **3**, 2917–2932.
- **IPCC** (2014) Climate Change 2014: impacts, adaptation, and vulnerability. United Kingdom and New York, NY, USA: Fifth assessment report of the Intergovernmental Panel on Climate Change Cambridge University Press, Cambridge, 1132 pp.
- **IPCC** (2018) Summary for policymakers. In Masson-Delmotte V, Zhai P, Pörtner H-O, Roberts D, Skea J, Shukla PR, Pirani A, Moufouma-Okia W, Péan C, Pidcock R, Connors S, Matthews JBR, Chen Y, Zhou X, Gomis MI, Lonnoy E, Maycock T, Tignor M & Waterfield T (eds.). Global Warming of 1.5°C. An IPCC Special Report on the impacts of global warming of 1.5°C above pre-industrial levels and related global greenhouse gas emission pathways, in the context of strengthening the global response to the threat of climate change, sustainable development, and efforts to eradicate poverty. IPCC, In press.
- Janssen P, Fuhr M & Bouget C (2019) Beyond forest habitat qualities: Climate and tree characteristics as the major drivers of epiphytic macrolichen assemblages in temperate mountains. *Journal of Vegetation Science* 30, 42–54.
- Jones SE, Tobias JA, Freeman R & Portugal SJ (2020) Weak asymmetric interspecific aggression and divergent habitat preferences at an elevational contact zone between tropical songbirds. *Ibis* 162, 814–826.
- Jump AS, Huang T-J & Chou C-H (2012) Rapid altitudinal migration of mountain plants in Taiwan and its implications for high altitude biodiversity. *Ecography* **35**, 204–210.
- Jung M, Reichstein M, Ciais P, Seneviratne SI, Sheffield J, Goulden ML, Bonan G, Cescatti A, Chen J, De Jeu R, Dolman AJ, Eugster W, Gerten D, Gianelle D, Gobron N, Heinke J, Kimball J, Law BE, Montagnani L, Mu Q, Mueller B, Oleson K, Papale D, Richardson AD, Roupsard O, Running S, Tomelleri E, Viovy N, Weber U, Williams C, Wood E, Zaehle S & Zhang K (2010) Recent decline in the global land evapotranspiration trend due to limited moisture supply. *Nature* 467, 951–954.
- Karger DN, Conrad O, Böhner J, Kawohl T, Kreft H, Soria-Auza RW, Zimmermann NE, Linder HP & Kessler M (2017) Climatologies at high resolution for the earth's land surface areas. *Scientific Data* **4**, 170122.
- Karger DN, Kluge J, Abrahamczyk S, Salazar L, Homeier J, Lehnert M, Amoroso VB & Kessler M (2012) Bryophyte cover on trees as proxy for air humidity in the tropics. *Ecological Indicators* 20, 277–281.
- Karger DN, Weigelt P, Amoroso VB, Darnaedi D, Hidayat A, Kreft H & Kessler M (2014) Island biogeography from regional to local scales: evidence for a spatially scaled echo pattern of fern diversity in the Southeast Asian archipelago. *Journal of Biogeography* **41**, 250–260.
- Karmalkar AV, Bradley RS & Diaz HF (2011) Climate change in Central America and Mexico: regional climate model validation and climate change projections. *Climate Dynamics* 37, 605.
- Kessler M (2001) Patterns of diversity and range size of selected plant groups along an elevational transect in the Bolivian Andes. *Biodiversity and Conservation* **10**, 1897–1921.

- Kessler M & Bach K (1999) Using indicator families for vegetation classification in species-rich Neotropical forests. *Phytocoenologia* **29**, 485–502.
- Kessler M, Herzog SK, Fjeldså J & Bach K (2001) Species richness and endemism of plant and bird communities along two gradients of elevation, humidity and land use in the Bolivian Andes. *Diversity and Distributions* 7, 61–77.
- Kessler M, Karger DN & Kluge J (2016) Elevational diversity patterns as an example for evolutionary and ecological dynamics in ferns and lycophytes. *Journal of Systematics and Evolution* **54**, 617–625.
- Kidane YO, Steinbauer MJ & Beierkuhnlein C (2019) Dead end for endemic plant species? A biodiversity hotspot under pressure. *Global Ecology and Conservation* 19, e00670.
- Kluge J & Kessler M (2011) Influence of niche characteristics and forest type on fern species richness, abundance and plant size along an elevational gradient in Costa Rica. *Plant Ecology* 212, 1109–1121.
- Krömer T, Kessler M, Robbert Gradstein S & Acebey A (2005) Diversity patterns of vascular epiphytes along an elevational gradient in the Andes. *Journal of Biogeography* 32, 1799–1809.
- Lawton RO, Nair US, Pielke RA Sr & Welch RM (2001) Climatic impact of tropical lowland deforestation on nearby montane cloud forests. *Science* 294, 584–587.
- Lenoir J, Gégout JC, Marquet PA, De Ruffray P & Brisse H (2008) A significant upward shift in plant species optimum elevation during the 20th century. *Science* **320**, 1768–1771.
- Lomolino MV (2001) Elevation gradients of species-density: historical and prospective views. *Global Ecology and Biogeography* **10**, 3–13.
- Mandl N, Lehnert M, Kessler M & Gradstein S (2010) A comparison of alpha and beta diversity patterns of ferns, bryophytes and macrolichens in tropical montane forests of southern Ecuador. *Biodiversity and Conservation* 19, 2359–2369.
- Marchese C (2015) Biodiversity hotspots: a shortcut for a more complicated concept. Global Ecology and Conservation 3, 297–309.
- McAdam SAM & Brodribb TJ (2012) Stomatal innovation and the rise of seed plants. *Ecology Letters* 15, 1–8.
- Mcadam SAM & Brodribb TJ (2013) Ancestral stomatal control results in a canalization of fern and lycophyte adaptation to drought. *New Phytologist* **198**, 429–441.
- Mickel JT & Smith AR (2004) *The Pteridophytes of Mexico*. USA: New York Botanical Garden Press. 727 pp.
- Moran R (1997) Flora Mesoamericana Pteridophyta. USA: New York Botanical Garden.
- Morueta-Holme N, Engemann K, Sandoval-Acuña P, Jonas JD, Segnitz RM & Svenning J-C (2015) Strong upslope shifts in Chimborazo's vegetation over two centuries since Humboldt. *Proceedings of the National Academy of Sciences* 112, 12741–12745.
- Myers N, Mittermeier RA, Mittermeier CG, Da Fonseca GAB & Kent J (2000) Biodiversity hotspots for conservation priorities. *Nature* **403**, 853–858.
- Nadkarni N & Solano R (2002) Potential effects of climate change on canopy communities in a tropical cloud forest: an experimental approach. *Oecologia* 131, 580–586.
- Neate-Clegg MH, Jones SE, Burdekin O, Jocque M & Şekercioğlu ÇH (2018) Elevational changes in the avian community of a Mesoamerican cloud forest park. *Biotropica* 50, 805–815.
- Nervo MH, Andrade BO, Tornquist CG, Mazurana M, Windisch PG & Overbeck GE (2019) Distinct responses of terrestrial and epiphytic ferns and lycophytes along an elevational gradient in Southern Brazil. *Journal of Vegetation Science* **30**, 55–64.
- **Oishi Y** (2018) Evaluation of the water-storage capacity of bryophytes along an altitudinal gradient from temperate forests to the alpine zone. *Forests* **9**, 433.
- Pouteau R, Meyer J-Y, Blanchard P, Nitta JH, Terorotua M & Taputuarai R (2016) Fern species richness and abundance are indicators of climate change on high-elevation islands: evidence from an elevational gradient on Tahiti (French Polynesia). *Climatic Change* 138, 143–156.
- **PPGI** (2016) A community-derived classification for extant lycophytes and ferns. *Journal of Systematics and Evolution* **54**, 563–603.
- Proctor MCF (2003) Comparative ecophysiological measurements on the light responses, water relations and desiccation tolerance of the filmy ferns

Hymenophyllum wilsonii Hook. and H. tunbrigense (L.) Smith. Annals of Botany 91, 717–727.

- **R Developing Core Team** (2020) *R: a language and environment for statistical computing R Foundation for Statistical Computing.* Vienna, Austria: R Foundation for Statistical Computing, Available athttp://www.R-project.org/
- Rahbek C (1995) The elevational gradient of species richness: a uniform pattern? *Ecography* 18, 200–205.
- Reyes-Chávez J, Fabiola R & Vega H (2018) Actualización taxonómica de las pteridofitas y licófitas (helechos) del Parque Nacional Montaña de Celaque, Honduras. *Revista Rosalia* 1, 26–35.
- Richards P & Evans G (1972) Biological flora of the British Isles: Hymenophyllum. Journal of Ecology 60, 245–268.
- Richards PW (1952) The Tropical Rain Forest: An Ecological Study, 2nd Edn. Cambridge University Press.
- Rogora M, Frate L, Carranza ML, Freppaz M, Stanisci A, Bertani I, Bottarin R, Brambilla A, Canullo R, Carbognani M, Cerrato C, Chelli S, Cremonese E, Cutini M, Di Musciano M, Erschbamer B, Godone D, Iocchi M, Isabellon M, Magnani A, Mazzola L, Morra Di Cella U, Pauli H, Petey M, Petriccione B, Porro F, Psenner R, Rossetti G, Scotti A, Sommaruga R, Tappeiner U, Theurillat JP, Tomaselli M, Viglietti D, Viterbi R, Vittoz P, Winkler M & Matteucci G (2018) Assessment of climate change effects on mountain ecosystems through a cross-site analysis in the Alps and Apennines. *Science of the Total Environment* 624, 1429–1442.
- Rojas-Alvarado AF (2003) New taxa, new records and redefined concepts in the Elaphoglossum sect. Elaphoglossum subsec. Pachyglossa (Lomariopsidaceae) from Mexico and Central America. Revista de Biologia Tropical 51, 1–32.
- Rojas-Alvarado AF (2012) Nuevos registros de licopodios (Lycopodiophyta) y helechos (Pteridophyta) para Honduras y el Parque Nacional Montañas de Celaque. *Revista Biodiversidad Neotropical* 2, 83–92.
- Rojas-Alvarado AF (2017) Three new species of ferns (Pteridophyta) from Mesoamerica. American Journal of Plant Sciences 8, 1329–1338.
- Saiz H, Dainese M, Chiarucci A & Nascimbene J (2021) Networks of epiphytic lichens and host trees along elevation gradients: Climate change implications in mountain ranges. *Journal of Ecology* **109**, 1122–1132.
- Sánchez-González A, Zúñiga EÁ & Tejero-Díez JD (2010) Richness and distribution patterns of ferns and lycopods in Los Mármoles National Park, Hidalgo, Mexico. *The Journal of the Torrey Botanical Society* 137, 373–379.
- Smith P, Price J, Molotoks A, Warren R & Malhi Y (2018) Impacts on terrestrial biodiversity of moving from a 2 C to a 1.5 C target. *Philosophical Transactions of the Royal Society A: Mathematical, Physical and Engineering Sciences* 376, 20160456.
- Song L, Liu W-Y & Nadkarni NM (2012) Response of non-vascular epiphytes to simulated climate change in a montane moist evergreen broad-leaved forest in southwest China. *Biological Conservation* 152, 127–135.
- Southworth J, Nagendra H, Carlson LA & Tucker C (2004) Assessing the impact of Celaque National Park on forest fragmentation in western Honduras. *Applied Geography* 24, 303–322.
- Still CJ, Foster PN & Schneider SH (1999) Simulating the effects of climate change on tropical montane cloud forests. *Nature* 398, 608–610.
- Stroud JT & Feeley KJ (2017) Neglect of the tropics is widespread in ecology and evolution: a comment on Clarke et al. *Trends in Ecology & Evolution* 32, 626–628.
- Warren R, Price J, Graham E, Forstenhaeusler N & Vanderwal J (2018) The projected effect on insects, vertebrates, and plants of limiting global warming to 1.5 C rather than 2 C. Science 360, 791–795.
- Watkins JE, Catherine C, Colwell RK & Moran RC (2006) Species richness and distribution of ferns along an elevational gradient in Costa Rica. *American Journal of Botany* 93, 73–83.
- Winkler M, Hülber K & Hietz P (2005) Effect of canopy position on germination and seedling survival of epiphytic bromeliads in a Mexican humid montane forest. *Annals of Botany* 95, 1039–1047.
- Wolf A, Zimmerman NB, Anderegg WRL, Busby PE & Christensen J (2016) Altitudinal shifts of the native and introduced flora of California in the context of 20th-century warming. *Global Ecology and Biogeography* 25, 418–429.

- Wolf JHD (1993) Diversity patterns and biomass of epiphytic bryophytes and lichens along an altitudinal gradient in the Northern Andes. Annals of the Missouri Botanical Garden 80, 928–960.
- Zhou Y, Ochola AC, Njogu AW, Boru BH, Mwachala G, Hu G, Xin H & Wang Q (2019) The species richness pattern of vascular plants along a tropical elevational gradient and the test of elevational Rapoport's rule depend on different life-forms and phytogeographic affinities. *Ecology and Evolution* 9, 4495–4503.
- Zotz G & Bader M (2009) Epiphytic plants in a changing world-global: change effects on vascular and non-vascular epiphytes. In Progress in Botany. Springer, pp. 147–170.
- Zotz G & Hietz P (2001) The physiological ecology of vascular epiphytes: current knowledge, open questions. *Journal of Experimental Botany* 52, 2067–2078.
- Zotz G, Hietz P & Schmidt G (2001) Small plants, large plants: the importance of plant size for the physiological ecology of vascular epiphytes. *Journal of Experimental Botany* 52, 2051–2056.