Anuran diversity distribution patterns in Lower Dibang Valley of Arunachal Pradesh, India

Jayanta K. Roy^{1,2*}, Ramie H. Begum¹, and M. Firoz Ahmed²

Abstract. The present study was conducted to estimate the anuran species diversity distribution patterns at Lower Dibang Valley with respect to secondary habitat conservation. Time-constrained Visual Encounter Surveys (VES) were conducted for amphibians followed with opportunistic observations during the study period. We compared the species diversity from three land use/land cover types that explained the available habitats and the importance of secondary forest in recolonizing anuran species during the course of study. Interestingly, anuran diversity measured from secondary/abandoned jhum and primary forest areas were found to be relatively equal (Shannon index; H: 2.77 and 2.76). The highest percentage of unique species was recorded from primary forest followed by secondary/abundant jhum and agriculture/settlement areas. However, secondary/abandoned jhum areas provided refuge for most anuran species normally inhabiting primary forest. We found beneficial human interaction along with secondary succession for creating habitat heterogeneity in secondary/abundant forest; and thus supports maximum anuran breeding habitats and species diversity in secondary/abundant jhum areas. Hence, secondary/abundant habitats were also important for anuran habitat conservation along with primary forest. We reported four new distribution records from Arunachal Pradesh: *Nanorana chayuensis, Hydrophylax leptoglossa, Odorrana chloronota* and *Theloderma moloch*.

Keywords. Arunachal Pradesh, anuran diversity, habitat heterogeneity, land use/land cover, Lower Dibang Valley

Introduction

Understanding amphibian diversity distribution patterns across different land use/land cover types are important for their conservation. The change in land use characteristics (Collins et al., 2003; Gibbs et al., 2005) due to human intervention following habitat fragmentation and habitat loss (Pawar and Birand, 2001; Stuart et al., 2004; Hayes et al., 2010) has an impact on the decline of amphibian populations globally. However, habitat heterogeneity created due to different agricultural practices such as jhum cultivation (traditional slash and burn agriculture or shifting cultivation; Pawar et al., 2004) at different scales enhance most amphibian species richness (Pawar et al., 2004; Loehle et al., 2005; Funk et al., 2005), followed by vegetation cover and local microclimate (Rios-Lopez and Aide, 2007). However, elevation and terrain types influence amphibian habitat characteristics, followed by human disturbances (Tocher et al., 1997; Pawar and Birand, 2001). The present study area, Lower Dibang Valley situated at the base of the eastern Himalayas, has land ownership classified in three broad categories: (1) community ownership (2) clan/ individual ownership and (3) government ownership. Our study was carried out across community reserve forest areas of Idu Mishmi. The habitat is mountainous (250-3500 m a.s.l.) and is represented by tropical moist evergreen forest, evergreen forest and grassland. Being part of the Eastern Himalayas, the district is home to numerous wildlife species including several endemic, vulnerable and threatened species (Choudhury, 1995; Choudhury, 2003; IBCN, 2015). However, studies on amphibians from the region are very limited, with only two amphibian inventories reported during the Abor Hill expedition (Annandale, 1912), which documented 25 species, followed by 30 species reported from Dehang Dibang Biosphere Reserve by Bordoloi et al. (2002). Our study along the Dibang river basin aimed to measure anuran diversity at three different land use/

¹ Department of Life Science and Bioinformatics, Assam University, Diphu Campus, Karbi Anglong–782460, Assam, India.

² Herpetofauna Research and Conservation Division, Aaranyak, 13 Tayab Ali Byelane, Bishnu Rabha Path, Beltola Tinali, Beltola, Guwahati–781028, Assam, India.

^{*} Corresponding author: roy.jayantakumar47@gmail.com

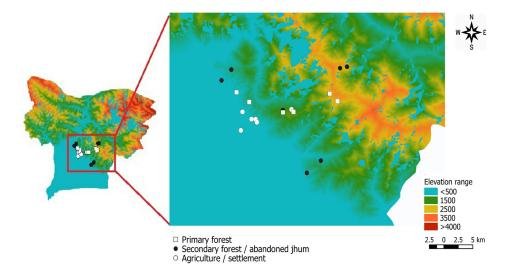


Figure 1. Study area map, showing sampling points from three land use/land cover types at Lower Dibang Valley, Arunachal Pradesh, India.

land cover types in relation to the degree of human disturbances at a local scale. This study is necessary, since the community reserve forests in Lower Dibang Valley is currently under constant human pressure and poorly protected.

Materials and Methods

The present study was conducted in Lower Dibang Valley of Arunachal Pradesh situated at the base of the eastern Himalayas between 27.133° to 28.583° N and 94.100° to 95.400° E along the Dibang river basin (Fig. 1). We surveyed the area from May to August 2015 at 19 sites categorized into three land use/land cover types i) agriculture/settlement (n=6); ii) secondary/abandoned jhum (n=7) and iii) primary forest areas (n=6) (Fig. 1). The amphibian survey was conducted by using Visual Encounter Surveys (VES; Crump and Scott, 1994) between 18:30-20:30 h and acoustic searches (Rödel and Ernst, 2004) along different streams and forest trails, shallow water bodies, agricultural lands were surveyed covering altitude from 250-2655 m. Shannon-Wiener Index (H) of species diversity (H) was estimated by using 'vegan' package in R 2.14 statistical tool for analysis (Oksanen et al., 2015) to compare species composition and habitat characteristics from three land use/land cover types. Pairwise Sørensen index of similarity was tested to compare the species composition among three land use/land cover types (Baselga, 2012). We did a pairwise Mann-Whitney U test to compare the number of individuals encountered from three land use/land cover types. To measure the effect of human disturbances on anuran distribution, we grouped disturbance variables into six categories: tree cutting, lopping, grass/bamboo/cane cutting, human/ domestic animal trail, number of people seen and other grazing livestock seen during the survey time period. The data for all disturbance variables were recorded in standard data sheet (Jhala et al., 2009). We did a Pearson correlation analysis between the anuran relative abundance with all disturbance variables to assess the influence of human intervention at three land use/land cover types.

Results

A total 31 anuran species representing five families and sixteen genera were recorded from Lower Dibang Valley of Arunachal Pradesh (Table 1). It included four new distribution records from Arunachal Pradesh: *Nanorana chayuensis, Hydrophylax (Hylarana) leptoglossa, Odorrana chloronota,* and *Theloderma moloch* (Fig. 2: A, B, C and D). Brief natural history notes on four anuran species were included in appendix 1. The highest anuran species richness was recorded from secondary/abandoned jhum areas (n=20), followed by primary forest areas (n=19). Species richness was lowest in areas under agriculture/settlement (n=13).

Table 1. List of anuran species encountered from three landuse/land cover types, Lower Dibang Valley of Arunachal Pra	ıdesh
during 2015.	

Sl. No.	Scientific Name	Family	Landuse/Land cover type		
			Agriculture/ settlement	Secondary/ abandoned jhum	Primary forest
1	Duttaphrynus melanostictus	Bufonidae	✓	✓	-
2	Duttaphrynus stuarti		_	\checkmark	\checkmark
3	Nanorana chayuensis	Dicroglossidae	_	\checkmark	\checkmark
4	Euphlyctis cyanophlyctis		\checkmark	\checkmark	\checkmark
5	Fejervarya pieri		\checkmark	-	-
6	Fejervarya syhadransis		\checkmark	-	-
7	Fejervarya nepalensis		_	\checkmark	-
8	Fejervarya teraiensis		\checkmark	\checkmark	-
9	Hoplobatrachus crassus		\checkmark	-	-
10	Hoplobatrachus tigerinus		\checkmark	\checkmark	-
11	Liurana medogensis		_	\checkmark	\checkmark
12	Xenophrys robusta	Megophryidae	\checkmark	\checkmark	\checkmark
13	Xenophrys sp1		_	-	\checkmark
14	Xenophrys sp2		_	\checkmark	\checkmark
15	Amolops marmoratus	Ranidae	\checkmark	\checkmark	\checkmark
16	Amolops viridimaculatus		_	_	\checkmark
17	Humerana humeralis		\checkmark	\checkmark	\checkmark
18	Odorrana chloronota		-	-	\checkmark
19	Hydrophylax leptoglossa		_	\checkmark	-
20	Polypedates himalayensis	Rhacophoridae	\checkmark	\checkmark	-
21	Rhacophorus maximus		\checkmark	\checkmark	\checkmark
22	Rhacophorus bipunctatus		-	-	\checkmark
23	Rhacophorus tuberculatus		_	_	\checkmark
24	Rhacophorus translineatus		_	\checkmark	\checkmark
25	Theloderma asperum		-	\checkmark	_
26	Theloderma moloch		_	-	\checkmark
27	Kurixalus naso		-	\checkmark	\checkmark
28	Kurixalus sp		_	-	\checkmark
29	Philautus sp1		\checkmark	\checkmark	_
30	Philautus sp2		-	\checkmark	_
31	Philautus sp3		-	-	\checkmark

✓ Species recorded during the survey

Species not recorded during the survey

Similarity in species composition (Sørensen similarity index: S_s) was found higher between agriculture/ settlement and secondary/abandoned jhum (S_s =0.61), followed by primary and secondary/abandoned forest, and agriculture/settlement and primary forest (S_s =0.31). We found all three land use/land cover types to have specific habitat features important for anuran distribution in the area. Among the 31 recorded anuran species, *Xenophrys* sp. 1, *Amolops viridimaculatus, Odorrana chloronota, Kurixalus* sp., *Philautus* sp. 3, *Rhacophorus bipunctatus, Rhacophorus tuberculatus,* and *Theloderma moloch,* were found only in primary forest areas (n=8, 25.81%). On the other hand, *Fejervarya pieri, Fejervarya syhadransis,* and *Hoplobatrachus*




Figure 2. New distribution records of four anuran species from Arunachal Pradesh, India: A - Nanorana chayuensis; B - Odorrana chloronota; C - Hydrophylax leptoglossa; D - Theloderma moloch.

crassus were found only in agricultural/settlement areas (n=3, 9.68%); Fejervarya nepalensis, Hydrophylax leptoglossa, Philautus sp. 2, and Theloderma asperum were found only in secondary/abandoned jhum areas (n=4, 12.9%) (Fig. 3). The Shannon-Wiener Index (H) of species diversity was found to be relatively equal for both primary forest and secondary/abandoned jhum areas (2.77 and 2.76) compared to agriculture/settlement areas (2.36). We found a significantly higher number of individuals from agriculture/settlement than primary forest areas (Mann-Whitney U test; U=57.5, n₁=13, n₂=19, p<0.05). However, we did not find significant differences in the number of individuals encountered in agriculture/settlement and secondary/abandoned jhum areas (U=96, n₁=13, n₂=21), or secondary/abandoned jhum and primary forest areas (U=142.5, n_1 =21, n_2 =13). However, from the mode of habitat requirements, we found differences in the proportion of anuran species occurrence at three land use/land cover types (Fig. 4).

The proportion of arboreal anurans was significantly affected at all three land use/land cover types (χ^2 =12.96,) followed by shallow water body (χ^2 =19.39), stream dwelling (χ^2 =22.49), and terrestrial anurans (χ^2 =28.57), with degrees of freedom (df) 2 and significant level (p) at <0.01 for all the cases.

From the disturbance variable estimation, we did not find significant relationship between anuran relative abundance and all disturbance variables (Fig. 5). However, the number of people seen and number of grazing livestock seen had a negative impact with the anuran relative abundance estimated from three land use/land cover types followed by tree cutting and grass/ bamboo/cane cutting (Fig. 5). We found the presence of human/domestic animal trails had a positive relationship with the anuran relative abundance estimated from three land use/land cover types followed by looping (Fig. 5).

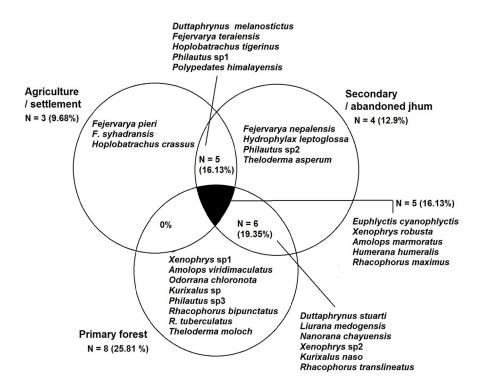


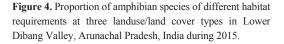
Figure 3. Distribution of unique and shared amphibian species richness among three land use/ land cover types in Lower Dibang Valley, Arunachal Pradesh, India during 2015.

Discussion

This study presented the distribution record of 31 anuran species recorded from Lower Dibang Valley district of Arunachal Pradesh. Previously Annandale (1912) and Bordoloi et al. (2002) reported amphibian diversity from Abor Hills (Siang River Basin) and Dihang-Dibang Biosphere Reserve (Siang and Dibang River Basins), respectively. The new locality recorded for Theloderma moloch from the Lower Dibang Valley provided information on microhabitat and natural history of the species for further research (Roy et al., 2017). Theloderma moloch is listed as Vulnerable (Dutta et al., 2004) and from Arunachal Pradesh it has been reported from Eaglenest Wildlife Sanctuary (Athreya, 2006), Abor Hills (Borah and Bordoloi, 2003) with no specific location, and from Mouling National Park (Pawar and Birand, 2001). The record of Nanorana chayuensis from 1484-2539 m a.s.l. considerably extends the known altitudinal distribution of this species. It was originally recorded at 1540 m (Ye, 1977) from China and later reported from Darjeeling district of West Bengal, India at 1860 m a.s.l. (Deuti and Ayyaswamy, 2008). The new locality recorded for *Hydrophylax leptoglossa* from Lower Dibang Valley district of Arunachal Pradesh. Previously this species was known to occur at low elevation in Assam, Mizoram, (Chanda, 1994; Lalremsanga et al., 2007a; Ahmed et al., 2009; Bortamuli et al., 2010).

The highest species diversity was recorded from secondary/abandoned jhum and primary forest areas, which implies a positive impact of secondary succession by providing breeding habitats for anuran species in secondary/abandoned jhum areas that were left as fallow land for several years. During the agricultural cycle, the fallow land becomes productive for amphibian recolonisation due to a mosaic of habitats created by jhum cultivation (Pawar et al., 2004). Thus, secondary habitats created in fallow land provided habitat for most anuran species to occur in secondary/abandoned jhum areas with having moderate canopy cover. The significantly higher species abundance in agriculture/settlements compared to primary forest areas is due to having generalist and widespread anuran species distribution in the agriculture/settlement areas (Barmuta et al., 2009).

■ Arboreal ■ Shallow water body ■ Stream dwelling □ Terrestrial 100% Species composition(%) 90% 80% 70% 60% 50% 40% 30% 20% 10% 0% Agriculture / Secondary / Primary forest settlement abandoned ihum Landuse/land cover types



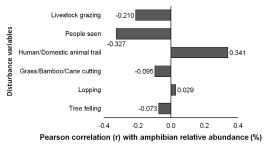


Figure 5. Correlation between amphibian relative abundance and all disturbance variables. (n=10 for all disturbance variables; not significant).

On the other hand, no significant difference in the anuran species abundance between secondary/abandoned jhum areas with agriculture/settlement and primary forest, probably because secondary/abandoned jhum acted as a transitional zone between highly disturbed agriculture/ settlement areas and undisturbed primary forested habitats. A reduced proportion of arboreal species were recorded in lowland agriculture/settlement areas that were exposed to sunlight that resulted in lower humidity and higher temperatures compared to primary forest with thick canopy and high humidity. It was found that at low elevations with low humidity and high temperature arboreal species experienced physiological constraints compared to forests at high elevation with high humidity (Naniwadekar and Vasudevan, 2007). On the other hand, the highest proportion of shallow water body species in agriculture/settlement areas was due to larger habitat areas in lowland areas as opposed to smaller or temporary water bodies in primary forests. However, secondary/abandoned jhum areas had an equitable proportion of anuran species as a transitional zone between the two land use/land cover types.

Amphibian habitat loss due to deforestation, habitat modification, monoculture and other human intervention were recorded worldwide (Collins et al., 2003; Stuart et al., 2004; Hayes et al., 2010). However, human disturbance is sometimes beneficial for anurans and other herpetofauna by creating breeding habitats at local scales following large scale habitat degradation due to continuous human intervention and deforestation. It was found that moderately disturbed and altered forests with a relatively high canopy support the most anuran species in the area and this was supported by previous studies on different herpetofauna species (Pawar et al., 2004; Gillespie et al., 2015; Cruz-Elizalde et al., 2016). Habitats created along forest trails, artificial pools for agriculture, and fallow cultivation land provided suitable environment for anurans. Along a forest trail, the change in space and habitat characteristics results in edge effects by altering biotic and abiotic factors (Singh et al., 2010). Edge effects, which vary in space and time (Laurance et al., 2007), influence forest structure and species composition (Laurance, 1991; Harper et al., 2005; Laurance et al., 2007). In the present study, we recorded significant anuran species richness along the edge of the forest, which is due to the adaptation of specific anuran species in modified/altered habitat followed by beneficial human interactions. As it has been observed in previous studies, edge effect increased prey availability and created habitat for many anuran species (Phillip et al., 1995). The anuran species abundant along the forest edge includes: Duttaphrynus stuarti, two species of Kurixalus, and all three species of Philautus recorded during our study period (Table 1). Hence, the secondary or degraded forest areas are of equal importance as amphibian breeding habitats compared to the primary forests in Lower Dibang Valley. Community awareness towards forest management practices for different agricultural practices is also important for amphibian habitat conservation in the area. Indigenous beliefs and religious forest management practices associated with taboos among the Idu Mishmi community peoples has significant importance to the high species richness in the study area.

Acknowledgements. Authors would like to thank the Rufford Small Grant Foundation for supporting this study. We thankful to the Department of Forest at Lower Dibang Valley of Arunachal Pradesh and Assam University as academic institution for providing necessary permission to conduct this study. We are always thankful to Aaranyak for providing all technical and logistic support during the study period. Special thanks to Prof. Sushil K. Dutta, Prof. A. Ohler for species identification and Dr. K. Vasudevan, CCMB, Hyderabad for his necessary suggestion during the study period. We are thankful to Jibi Pulu providing local guidance and lodging facilities in Roing. Dr. Anukul Nath from WII for providing literature during this study. Dr. Snageeta Halflongbar, Dr. Freeman Bodo, Peter Singner, Zila Mithi, Gapo Miuli and Regon Menda for their guidance and help during this study.

References

- Annandale, N. (1912): Zoological Results of the Abor Expedition, 1911–1912. Record Indian Museum, Calcutta 8: 7–59.
- Athreya, R. (2006): Eaglenest Biodiversity Project (2003–2006): Conservation Resources for Eaglenest Wildlife Sanctuary, Kaati Trust, Pune, web-version.
- Ahmed, M.F., Das, A., Dutta, S.K. (2009): Amphibians and Reptiles of Northeast India: a Photographic Guide. Guwahati, Assam, India, Aaranyak. 169 pp.
- Baselga, A. (2012): The relationship between species replacement, dissimilarity derived from nestedness, and nestedness. Global Ecology and Biogeography 21: 1223–1232.
- Bordoloi, S., Borah, M.M., Sarmah, P.K., Sarma, J. (2002): Amphibian and Insect fauna of Amphibian habitats of Dehang Debang Biosphere Reserve, Arunachal Pradesh. Himalayan Biosphere Reserves (Biannual Bulletin) 4 (1 & 2).
- Borah, M.M., Bordoloi, S. (2003): Altitudinal distribution pattern of Amphibian fauna of Arunachal Pradesh with special reference to Dehang Debang Biosphere Reserve, Arunachal Pradesh, India, Himalayan Biosphere Reserve Bulletin, 5: 51–55.
- Barmuta, L., Watson, A., Clarke, A., Clapcott, J. (2009): The importance of headwater streams. Waterlines report, National Water Commission, Canberra.
- Bortamuli, T., Bordoloi, S., Ohler, A., Grosjean, S. (2010): External morphology, buccopharyngeal anatomy and development rate of the tadpoles of two Asian Ranidae (Amphibia: Anura), *Hylarana humeralis* (Boulenger, 1887) and *Hylarana leptoglossa* (Cope, 1868). Journal of Natural History 44: 421–445.
- Chanda, S.K. (1994): Anuran (Amphibia) fauna of northeast India. Memoirs of the Zoological Survey India, 18: 1–143.
- Choudhury, A.U. (1995): White-winged Wood Duck in Mehao and Pakhui Sanctuaries, Arunachal Pradesh. IWRB TWRG Newsletter 7: 12.
- Choudhury, A.U. (2003): The Mammals of Arunachal Pradesh. Regency Publications, New Delhi.
- Collins, J.P., Brunner, J.L., Miera, V., Parris, M.J., Schock, D.M., Storfer. A. (2003): Ecology and evolution of infectious disease. In R.D. Semlitsch (ed.), Amphibian Conservation: 137–151. Smithsonian Institution, Washington, D.C.
- Crump, M.L., Scott, N.J., Jr (1994): Visual encounter surveys. Measuring and monitoring biological diversity: standard methods for amphibians (ed. by W.R. Heyer, M.A. Donnelly, R.W. McDiarmid, L.C. Hayek and M.S. Foster), pp. 84–92. Smithsonian Institution, Washington DC.

- Cruz-Elizalde, R., Berriozabal-Islas, C., Hernández-Salinas, U., Martínez-Morales, M.A., Ramírez-Bautista, A. (2016): Amphibian species richness and diversity in a modified tropical environment of central Mexico. Tropical Ecology 57: 407–417.
- Dutta S., Bordoloi, S., Borah M.M. (2004): Theloderma moloch, the IUCN Red List of Threatened Species 2004: e.T58805A11841755. URL; doi: 10.2305 IUCN.UK.2004. RLTS.T58805A11841755.en.
- Deuti, K., Ayyaswamy, A. K. (2008): Geographic distribution: Nanorana chayuensis. Herpetological Review 39: 234.
- Das, A., Sharma, P., Surendran, H., Nath, A., Ghosh, S., Dutta, D, Mondol, J., Wangdi, Y. (2016): Additions to the herpetofauna of Royal Manas National Park, Bhutan, with six new country records. Herpetology Notes 9: 261–278.
- de Maynadier, P.G., Hunter, M.L Jr. (1995): The relationship between forest management and amphibian ecology: a review of the North American literature. Environmental Reviews 3: 230–61.
- Funk, W.C., Greene, A.E., Corn, P.S., Allendorf, F.W. (2005): High dispersal in a frog species suggests that it is vulnerable to habitat fragmentation. Biology Letters 1: 13–16.
- Gibbs, J.P., Whiteleather, K.K., Schueler, F.W. (2005): Changes in frog and toad populations over 30 years in New York State. Ecological Applications 15: 1148–1157.
- Gunther, A. C. L. G. (1876). Third report on collections of Indian reptiles obtained by the British Museum. Proceedings of the Zoological Society of London 1875: 567–577.
- Gillespie, G.R., Howard, S., Stroud, J.T., Ul-Hassanah, A., Campling, M., Lardner, B., Scroggie, M.P., Kusrini, M. (2015): Responses of tropical forest herpetofauna tomoderate anthropogenic disturbance and effects of natural habitat variation in Sulawesi, Indonesia. Biological Conservation **192**: 161–173.
- Hammer, O., Harper, D.A.T., Ryan, P.D. (2001): Paleontological Statistics Software Package for Education and Data Analysis (PAST). Palaeontologica Electronica 4: 9.
- Harper, K. A., Macdonald, S. E., Burton, P. J., Chen, J., Brosofske, K. D., Saunsders, S. C., Euskirchen, E. S., Roberts, D., Jaiteh, M. S., Essen, P.A. (2005): Edge influence on forest structure and composition in fragmented landscapes. Conservation Biology 19: 768–782.
- Hussain, B., Gogoi, J., Choudhury, N.K., Baruah, B.K., Sharma, D.K., Kalita, J., Sengupta, S. (2007): *Rana humeralis* – a new record from Assam and Arunachal Pradesh, India, with notes on its morphometry and natural history. Russian Journal of Herpetology 14: 167–171.
- Hayes, T.B., Falso, P., Gallipeau, S. and Stice, M. (2010): The cause of global amphibian declines: a developmental endocrinologist's perspective. Journal of Experimental Biology 213: 921.
- IBCN (Indian Bird Conservation Network). (2015): Arunachal Pradesh, India. Web: www.ibcn.in
- Jhala, Y.V., Qureshi, Q., Gopal, R., Amin, R. (2009): Field Guide: Monitoring tigers, co-predators, prey and their habitats. Third ed. Technical Publication of National Tiger Conservation Authority, New Delhi and the Wildlife Institute of India, Dehradun.
- Laurance, W.F. (1991): Edge effects in tropical forest fragments: application of a model for the design of nature reserves. Biological Conservation 57: 205–219.
- Loehle, C., Wigley, B.T., Shipman, P.A., Fox, S.F., Rutzmoser,

S., Thill, R.E., Melchiors, M.A. (2005): Herpetofaunal species richness responses to forest landscape structure in Arkansas. Forest Ecology and Management 209: 293–308.

- Laurance WF, Nascimento H.E.M., Laurance, S.G., Andrade, A., Ewers R.M., et al (2007): Habitat Fragmentation, Variable Edge Effects, and the Landscape-Divergence Hypothesis. PLoS ONE 2: e1017.
- Lalremsanga, H. T., Sailo, S., Kharbuli, B., Hooroo, R. N. K. (2007): Record of *Sylvirana leptoglossa* (Cope, 1868) (Anura: Ranidae) from Kolasib district, Mizoram, northeastern India. Frog Log 13: 9–10.
- Lau, M.W.N., Baorong, G., Huiqing, G., Haitao, S., Zhigang, Y., van Dijk, P.P., Truong, N., Bain, R., Dutta, S., Sengupta, S., Bordoloi, S. (2004): *Odorrana chloronota*. (errata version published in 2016) The IUCN Red List of Threatened Species 2004: e.T58576A86154712.
- Mathew, R., Sen, N. (2010): Pictorial Guide to Amphibians of North East India. Kolkata, India: Zoological Survey of India: 1–144. ISBN 978-81-8171-247-9.
- Naniwadekar, R., Vasudevan, K. (2007): Patterns in diversity of anurans along an elevational gradient in the Western Ghats, South India. Journal of Biogeography 34: 842–853.
- Ohler, A., Dubois, A. (2006): Phylogenetic relationships and generic taxonomy of the tribe *Paini* (Amphibia, Anura, Ranidae, Dicroglossinae) with diagnoses of two new genera. Zoosystema 28: 769–784.
- Oksanen, J., Blanchet, F.G., Kindt, R., Legendre, P., Minchin, P.R., O'Hara, R.B., Simpson, G.L., Solymos, P., Henry, M., Stevens, H., Wagner, H. (2015): Vegan: Community Ecology Package, available at: http://CRAN.R-project.org/package=vegan

- Pawar, S.S., Rawat, G.S., Choudhury, B.C. (2004): Recovery of frog and lizard communities following primary habitat alteration in Mizoram, Northeast India. BMC Ecology 4: 10.
- Pawar, S., Birand, A. (2001): A survey of amphibians, reptiles and birds in northeast India. CERC Technical Report-6; Center for Eco-logical Research and Conservation, Mysore.
- Rios-Lopez, N., Aide, T.M. (2007): Herpetofaunal dynamics during secondary succession. Herpetologica 63: 35–50.
- Roy, J.K., Begum, R.H., Ahmed, M.F. (2017): Report on poorly known *Theloderma moloch* (Annandale, 1912) from Arunachal Pradesh, Northeast India. Russian Journal of Herpetology 24: 248–250.
- Sichuan Institute of Biology Herpetology Department. (1977): A survey of amphibians in Xizang (Tibet). Acta Zoologica Sinica/ Dong wu xue bao. Beijing 23: 54-63.
- Stuart, S.N., Chanson, J.S., Cox, N.A., Young, B.E., Rodrigues, A.S.L., Fischman, D.L., Waller, R.W. (2004): Status and trends of amphibian declines and extinctions worldwide. Science 306: 1783–1786.
- Singh, J.S., Singh, S.P. and Gupta, S.R. (eds). (2010): Ecology, Environment & Resource Conservation, Anamaya Publishers, New Delhi, 190–191 pp.
- Tocher, M. D., Gascon, C. and Zimmerman, B. L. (1997): Fragmentation effects on a central Amazonian frog community: a ten-year study. Pp. 124–137 in W. F. Laurance, and R. O. Bierregaard Jr., eds. Tropical forest remnants: ecology, management, and conservation of fragmented communities. University of Chicago Press, Chicago, IL.

Appendix 1

Natural history notes on four anuran species records:

Nanorana chayuensis (Ye, 1977) (Fig. 2, A): We reported this species in our study area along an elevational range 1484-2539 m a.s.l. during July. Previously, it was reported from Darjeeling district of West Bengal (1860 m a.s.l.) by Deuti and Ayyaswamy (2008). *Nanorana chayuensis* is characterized by two oval patches of spines, with 33 to 56 spines on each patch on the chest of the male during the breeding season (Ohler and Dubois, 2006). All the individuals were encountered in fast flowing streams with slippery boulders and banks steep angles in first order streams. It is moderately large in size (SVL=62.11-84.11 mm, n=6).

Odorrana chloronota (Gunther, 1876) (Fig. 2, B): We recorded this species from Lower Dibang Valley (252-680 m a.s.l.) during April-July. It has wide distribution in Northeast India including Assam, Meghalaya, Nagaland, Manipur, and Mizoram (Lau et al., 2004). *Odorrana choloronata* is bright green on the dorsum, with 5-6 dark spots; fingers free, toe fully webbed, tympanum distinct and round. Individuals were encountered mostly from lowland stream areas they were present along edge of fast flowing stream with thick canopy cover (75-85 %); humid forest (80-90 %). The SVL measured for one individual of the species was 70.81 mm (n=14).

Hydrophylax leptoglossa (Cope, 1868) (Fig. 2, C): We recorded two individual of this species from the study area (488 m a.s.l.) on June near Sally Lake. Both the individuals were calling from ground covered by thick bushes near the lake. In Northeast India, *Hydrophylax leptoglossa* was reported from Assam (Ahmed et al., 2009; Bortamuli et al., 2010; Chanda 1994; Matthew and Sen 2010; Hussain et al., 2007) and Mizoram (Lalremsanga et al., 2007). *Hydrophylax leptoglossa* is characterised by cream coloured dorsolateral fold running from posterior eye to the vent; tympanum distinct and round (Ahmed et al., 2009). SVL: 49.37 and 50.34.

Theloderma moloch (Annandale, 1912) (Fig. 2, D): We recorded this species from Lower Dibang Valley (780-910 m a.s.l.) during May–July. Annandale (1912) originally described this species from Abor Hill and it was later reported from Mouling National Park (not confirmed), Abor Hills, Eaglenest Wildlife Sanctuary and Pakke Tiger Reserve (Pawar and Birand, 2001; Borah and Bordoloi, 2003; Athreya, 2006). *Theloderma moloch* is grayish brown in colour and characterized by a prominent, more or less serrated ridge on dorsal side of the body (Annandale, 1912; Chanda, 1994). Individuals at two sites were found calling from a tree crevice filled with rainwater. The tree was uprooted and had fallen nearly horizontal to the ground, but leaned on other tree. SVL 36.10-39.46 mm (n=4).